

LEGEND

-  State Boundary
-  County Boundary
-  Borough Boundary
-  City Boundary
-  Fully Controlled Access (Interstate)
-  Fully Controlled Access (Toll)
-  US Route
-  PA Route
-  State Route
-  Local Road
-  County Seats
-  Traffic Volume Number
-  State Maintained Bridge


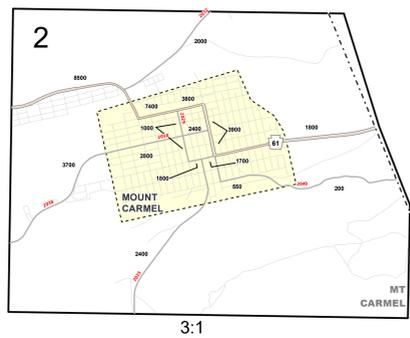
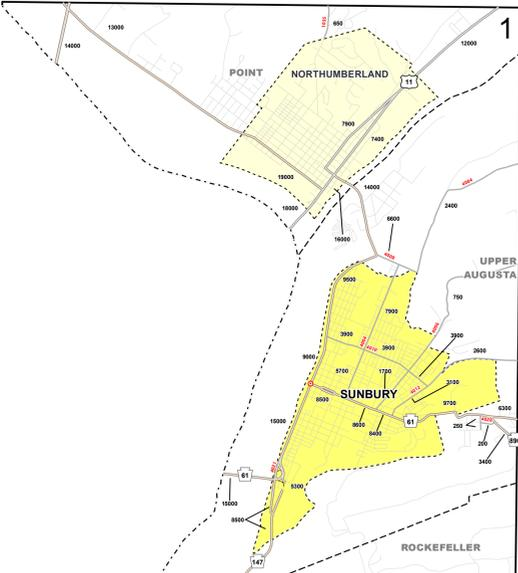
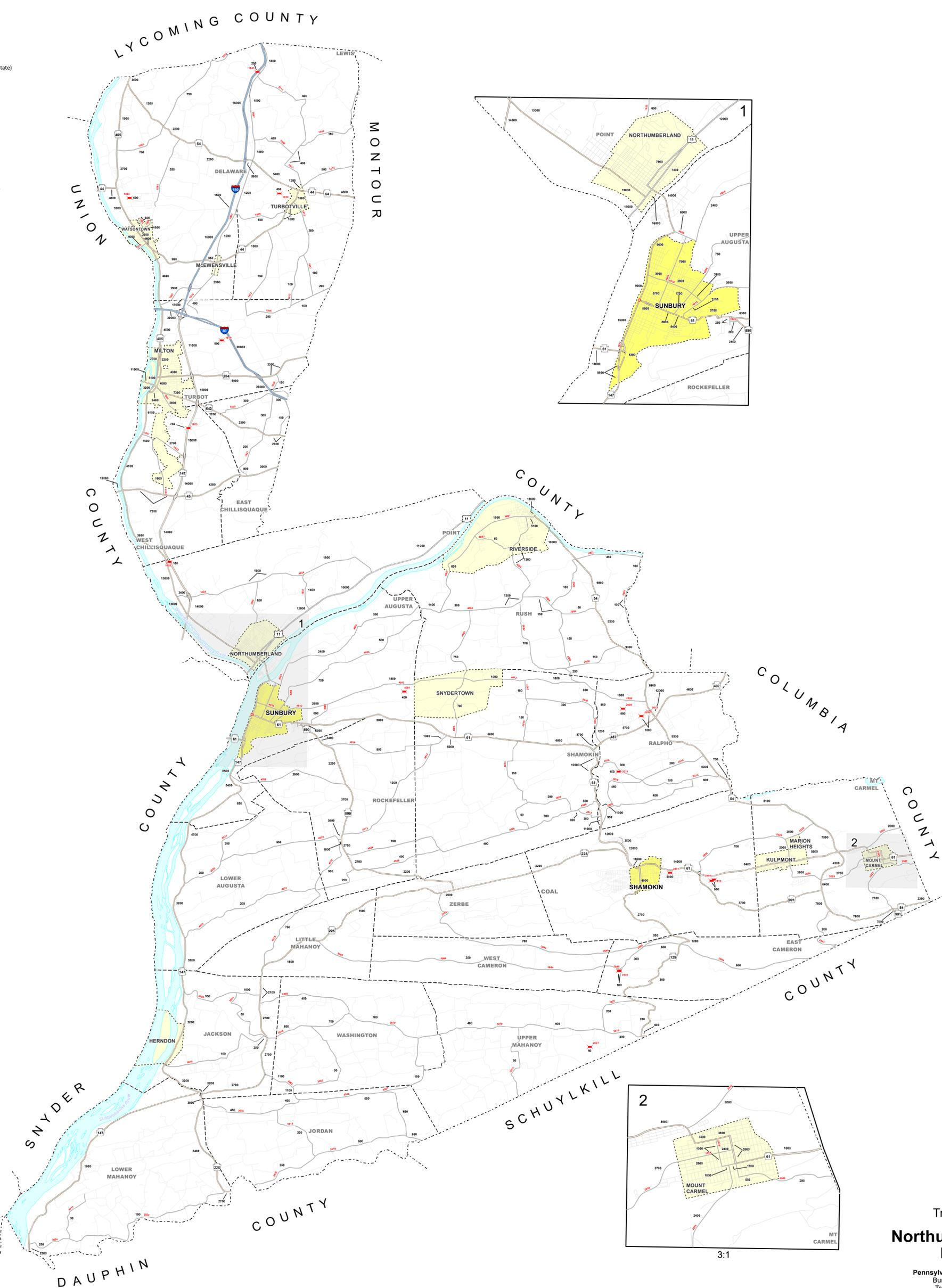
Volumes shown are annual average daily traffic based on the most current information available.

Enlargement scale is 2:1 unless noted otherwise.

Copies of this map are available at nominal cost.
Contact:
 Pennsylvania Department of Transportation
 Sales Store
 P.O. Box 2028
 Harrisburg, Pennsylvania 17105-2028
 Telephone: (717) 787 - 6146

The Commonwealth makes no warranty or representation, either expressed or implied, with respect to traffic volume data, including its quality, merchantability, or fitness for a particular purpose.

The data is provided "as is" and the user assumes the entire risk as to its quality and performance.



2022
AADT Traffic Volume Map
 Published August 2023
Northumberland County
 Pennsylvania

Prepared by the
 Pennsylvania Department of Transportation
 Bureau of Planning and Research
 Transportation Planning Division
 In cooperation with the
 U.S. Department of Transportation
 Federal Highway Administration